
DRAFT PRIORITIZATION 7.0 DIVISION NEEDS LOCAL INPUT POINT ASSIGNMENTS - MID-EAST RURAL PLANNING ORGANIZATION TIER 1A - HIGHWAY PROJECT RANKINGS IN BEAUFORT COUNTY

Internal ID	SPOT ID	Mode	Primary County (Within MERPO)	Route / Facility / Project Name	From / Cross Street / Location	To / Cross Street	Description	Division Needs Quantitative Score	Weighted Division Needs Quantitative Score (50%)	Combined County Priority Weighted Score (25%)	Combined Division Priority Weighted Score (25%)	Supplemental Project Development Points	Total Local Input Point Score	Rank	% Project within MERPO	Draft LIP Assignment	Reason for Deviation (If Applicable)
P7HWC-01	H090103-E	Highway	Beaufort	US 17	SR 1130 (C.C. Road)	0.4 miles South of SR 1127 (Possum Track Road)	Widen to Multi-Lanes. Project ends .4 miles South of SR 1127 to join up with existing 4-lane section.	14.02	7.01	25.00	18.75	20.00	70.76	1	100	100	
P7HW-07	H230030	Highway	Beaufort	US 264 (John Small Avenue)	SR-1501 (Highland Dr)	SR-1303 (Brick Kiln Rd)	Convert existing four- lane with TWLTL to four- lane divided with 17 ft. 6 in. concrete median.	36.28	18.14	25.00	25.00	0.00	68.14	2	100	100	
P7HWC-02	H170813	Highway	Beaufort	NC 32	Brick Kiln Road	N/A	Improve intersection for safety and accommodate bicycles with wider lanes. The road is on a State Bike Route and East Coast Greenway.	25.45	12.73	25.00	0.00	30.00	67.73	3	100	0	
P7HW-06	H230132	Highway	Beaufort	US 264	NC-92	N/A	Convert existing intersection to one-lane roundabout.	26.62	13.31	25.00	25.00	0.00	63.31	4	100	0	
P7HW-01	H230116	Highway	Beaufort	US 264 Bypass (New Route - Washington Northern Bypass)	SR-1410 (VOA Rd)	US-17	Construct four-lane divided freeway on new location with 46' depressed median and paved shoulders. Construct interchanges at US-264, SR-1001 (Cherry Run Rd), and US-17.	24.38	12.19	25.00	0.00	20.00	57.19	5	100	0	
P7HW-05	H090738-A	Highway	Beaufort	NC 33	NC-306	US-17 BYP	Widen roadway to two- lane with TWLTL with 12 ft. lanes and 2 ft. paved shoulders.	19.53	9.77	25.00	0.00	20.00	54.77	6	100	0	
P7HW-17	H090738-B	Highway	Beaufort	NC 33	US 17 Busines	SR-1568 (Calvert St)	Widen roadway to two- lane TWLTL with 12 ft. lanes and paved shoulders.	22.00	11.00	22.38	0.00	20.00	53.38	7	100	0	
P7HW-02	H231222	Highway	Beaufort	US 264 Bypass (New Route - Washington Northern Bypass)	US-17	SR-1422 (Market St Ext)	Construct four-lane divided freeway on new location with 46 ft. depressed median and paved shoulders.	12.33	6.17	25.00	0.00	10.00	41.17	8	100	0	
P7HW-03	H231227	Highway	Beaufort	US 264 Business (New Route - Washington Northern Bypass)	SR-1422 (Market St Ext)	SR-1507 (Slatestone Rd)	Construct four-lane divided freeway on new location with 46 ft. depressed median and paved shoulders.	11.58	5.79	25.00	0.00	10.00	40.79	9	100	0	
P7HW-04	H231236	Highway	Beaufort	US 264 Bypass (New Route - Washington Northern Bypass)	SR-1507 (Slatestone Rd)	US-264 (West of N Asbury Church Rd)	Construct four-lane divided freeway on new location with 46 ft. depressed median and paved shoulders	5.90	2.95	25.00	0.00	10.00	37.95	10	100	0	
P7HWO-03	H090103-D	Highway	Beaufort	US 17	SR 1646 (Mile Road) in Craven County	SR 1130 (C.C. Road) in Beaufort County	Widen to Multi-Lanes.	23.46	11.73	0.00	0.00	20.00	31.73	11	0	0	
P7HW-08	H230844	Highway	Beaufort	SR 1509 (New Route - Aerospace Industrial Park Road)	SR-1509 (Springs Rd)	US-17 Busines (Carolina Ave)	Construct two-lane undivided roadway on new location with 12' lanes and 2' paved shoulders.	11.22	5.61	0.00	0.00	0.00	5.61	12	100	0	



DRAFT PRIORITIZATION 7.0 DIVISION NEEDS LOCAL INPUT POINT ASSIGNMENTS - MID-EAST RURAL PLANNING ORGANIZATION TIER 1B - HIGHWAY PROJECT RANKINGS IN MARTIN COUNTY


Internal ID	SPOT ID	Mode	Primary County (Within MERPO)	Route / Facility / Project Name	From / Cross Street / Location	To / Cross Street	Description	Division Needs Quantitative Score	Weighted Division Needs Quantitative Score (50%)	Combined County Priority Weighted Score (25%)	Combined Division Priority Weighted Score (25%)	Supplemental Project Development Points	Total Local Input Point Score	Rank	% Project within MERPO	Draft LIP Assignment	Reason for Deviation (If Applicable)
P7HW-12	H192969	Highway	Martin	US 64 (Future I-87)	NC-11 / US-13	NC-903	Upgrade existing freeway to Interstate Standards. To include ITS and Signing Improvements, existing ramps (Exits 502,505, 507, 512, & 514) widen to 16' lane width. Future I-87.	17.87	8.93	20.25	0.00	20.00	49.18	1	81	100	
P7HWO-01	H185274	Highway	Martin	US 17	US 64	N/A	Construct interchange to allow mobility on future 187	20.38	10.19	18.75	0.00	20.00	48.94	2	100	0	Not recommended for LIP assignments in Tier 1B. Project would be included as part of H192972.
P7HWC-03	H192972	Highway	Martin	US 17 (Future I-87)	US 64	Roanoke River Bridge	Upgrade Arterial to Interstate Standards	21.33	10.66	25.00	0.00	10.00	45.66	3	100	100	Recommended for LIP assignments in Tier 1B. Next highest-ranking project.
P7HW-13	H230843	Highway	Martin	NC 11	NC-125	Martin/Bertie Line	Widen to 12' lanes with 2' paved shoulders.	20.06	10.03	25.00	0.00	10.00	45.03	4	100	0	
P7HWO-02	H231288	Highway	Martin	US 17	US 64 Alt	Martin County/Bertie County Line, South end of Roanoke River Bridge		19.01	9.50	25.00	0.00	10.00	44.50	5	100	0	
P7HWO-05	H141724	Highway	Martin	US 17 (Future I-87)	US 64 at Williamston	US 13 North at Windsor	Upgrade roadway to Interstate. By improving the current major thoroughfare to an interstate, the project is intended to improve mobility, connectivity, as well as encouraging economic development. In conjunction with these improvements, the safety along the corridor should increase as access is more appropriately managed.	19.56	9.78	2.50	0.00	20.00	32.28	6	10	0	
P7HW-09	H230842	Highway	Martin	SR 1106 (Eds Grocery Rd)	SR-1001 (E Bear Grass Rd)	SR-1142 (Prison Camp Rd)	Widen to 12 ft. lanes with 2 ft. paved shoulders.	12.39	6.20	12.50	0.00	10.00	28.70	7	100	0	
P7HWO-04	H090201	Highway	Martin	NC 11	NC 903 in Martin County	US 13 Bypass north of Ahoskie in Hertford County	Widen to Multi-Lanes	24.09	12.04	1.00	0.00	10.00	23.04	8	8	0	
P7HWO-06	H185341	Highway	Martin	US 17 (Future I-87)	US 13 Business, US 17 Business, George Gray Road	SR 1521 (Cedar Landing Road)	Upgrade to interstate standards	20.39	10.20	0.00	0.00	10.00	20.20	9	3	0	

P7HW-10	H170819	Highway	Martin	SR 1159 (Robersonville Products Road)	SR-1159 (3rd St Extension / Robersonville Products Road), three-lane section east of Robersonville	NC-903	Widen road from 20 to 28 feet and add pavement strengthening.	13.50
P7HW-11	H230845	Highway	Martin	US 64 (Future I-87)	SR 1303 (Dixon Rd)	N/A	Convert existing grade separation to interchange.	6.17

				r							
903	Widen road from 20 to 28 feet and add pavement strengthening.	13.50	6.75	0.00	0.00	10.00	16.75	10	100	0	
A	Convert existing grade separation to interchange.	6.17	3.08	0.00	0.00	0.00	3.08	11	100	0	


100	0
100	0





DRAFT PRIORITIZATION 7.0 DIVISION NEEDS LOCAL INPUT POINT ASSIGNMENTS - MID-EAST RURAL PLANNING ORGANIZATION TIER 1C - HIGHWAY PROJECT RANKINGS IN PITT COUNTY

Internal ID	SPOT ID	Mode	Primary County (Within MERPO)	Route / Facility / Project Name	From / Cross Street / Location	To / Cross Street	Description	Division Needs Quantitative Score	Weighted Division Needs Quantitative Score (50%)	Combined County Priority Weighted Score (25%)	Combined Division Priority Weighted Score (25%)	Supplemental Project Development Points	Total Local Input Point Score	Rank	% Project within MERPO	Draft LIP Assignment	Reason for Deviation (If Applicable)
P7HW-14	H231349	Highway	Pitt	US 13, NC 11	US-264 Alternate	NC 30	Upgrade to freeway / interstate standards.	18.05	9.02	25.00	25.00	20.00	79.02	1	65	100	
P7HWC-05	H192966	Highway	Pitt	NC 43	Worthington Road	NC 102	Widen roadway to 4- lane divided with 46 depressed median and paved shoulders. Bus stop improvements including shelters and benches or mobility hubs along the corridor shall be considered where appropriate.	25.08	12.54	25.00	25.00	10.00	72.54	2	64	100	
P7HWO-08	H231419	Highway	Pitt	NC 11	SR 1108 Littlefield Rd	N/A	Convert existing signalized intersection to a RCI	22.28	11.14	25.00	25.00	10.00	71.14	3	44	0	
P7HWC-04	H170366	Highway	Pitt	NC 33	SR 1755 (Blackjack- Simpson Road)	SR 1760 (Mobleys Bridge Road)	Widen existing section of NC 33 to 4-lane divided boulevard with paved shoulders. Improve select intersections and create partial access control at minor intersections improving safety: Replace bridge over Chicod Creek. Add a shared use path and crossing options	22.65	11.33	25.00	0.00	30.00	66.33	4	48	0	
P7HW-15	H231352	Highway	Pitt	US 13, NC 11	NC 30	US-64 (Future I-87)	Upgrade to freeway / interstate standards.	14.10	7.05	21.25	0.00	20.00	48.30	5	85	0	
P7HW-16	H142101	Highway	Pitt	US 264, US 264 Bypass (Greenville Blvd NE)	NC 11 / US 13 (N Memorial Dr) in Pitt County	SR-1410 (VOA Rd) in Beaufort County	Upgrade roadway to limited control-of-access with service roads.	22.80	11.40	12.51	0.00	20.00	43.91	6	55	0	
P7HWO-07	H231221	Highway	Pitt	NC 11	NC 148 (Felix Harvey Pkwy)	NC 11 Bypass (South West Bypass)	Upgrade Expressway to Freeway (some on new location)	19.83	9.92	10.88	0.00	20.00	40.79	7	34	0	
P7HW-18	H230298	Highway	Pitt	NC 33	NC-42 (At Scotts Crossroads)	NC-222 (At Belvoir Crossroads)	Widen existing facility to four-lane divided with 46' depressed median and paved shoulders.	15.49	7.74	8.13	0.00	10.00	25.87	8	65	0	




DRAFT PRIORITIZATION 7.0 DIVISION NEEDS LOCAL INPUT POINT ASSIGNMENTS - MID-EAST RURAL PLANNING ORGANIZATION TIER 2 - NON-HIGHWAY PROJECT RANKINGS IN BEAUFORT, MARTIN AND PITT COUNTIES

Internal ID	SPOT ID	Mode	Primary County (Within MERPO)	Route / Facility / Project Name	From / Cross Street / Location	To / Cross Street	Description	Division Needs Quantitative Score	Weighted Division Needs Quantitative Score (50%)	Combined County Priority Weighted Score (25%)	Combined Division Priority Weighted Score (25%)	Supplemental Project Development Points	Total Local Input Point Score	Rank	% Project within MERPO	Draft LIP Assignment	Reason for Deviation (If Applicable)
P7AV-03	A231356	Aviation	Martin	MCZ - Martin County Airport: AWOS & Beacon Clearing, and Land Acquisition	Project is located at Martin County Airport, near the Town of Everetts. Area of influence is Martin County.	N/A	Acquire land adjacent to MCZ (east side) for clearing. Includes PC Project Request Number: 4876.	28.60	14.30	25.00	25.00	10.00	74.30	1	100	100	
P7AV-01	A231354	Aviation	Martin	MCZ - Martin County Airport: Fencing	Project is located at Martin County Airport in the central area of the county. Nearest municipality is the Town of Everetts to the south, and the area of influence is Martin County.	N/A	MCZ currently lacks full perimeter fencing. Wildlife such as deer are frequently spotted on the runway, causing significant safety issues for pilots attempting to take off and land . The Martin County Airport Commission wishes to have wildlife exclusion fencing with barbed wire and skirt around the full perimeter of the airport in order to prevent wildlife and trespassers from encroaching. Includes PC Project Request Number: 3063.	25.95	12.98	25.00	25.00	10.00	72.98	2	100	100	
P7BP-05	B192820	Bicycle & Pedestrian	Beaufort	SR-1501 (Highland Dr)	Health Department (S Reed Dr)	ECU Health Beaufort Hospital (E 12th St)	Construct sidewalks along roadway.	22.59	11.30	25.00	18.75	10.00	65.05	3	100	100	
P7BP-07	B231391	Bicycle & Pedestrian	Martin	SR-1001 (E Bear Grass Rd)	SR-1106 (N Rogers St)	Taylor Est	Construct sidewalks along roadway.	5.01	2.51	25.00	25.00	10.00	62.51	4	100	0	
P7AV-04	A231357	Aviation	Beaufort	OCW - Warren Field: Runway 5-23 Taxiway	Project is located at Washington-Warren Airport (OCW). Area of influence is the City of Washington.	N/A	Construct full-length parallel taxiway along runway 5-23. Includes PC Project Request Number (Not Available)	35.78	17.89	25.00	0.00	10.00	52.89	5	100	0	
P7FY-02	F231438	Ferry	Beaufort	Aurora - Bayview	Bayview-Aurora	N/A	Replace Bayview and Aurora Operations Buildings / Comfort Centers.	30.77	15.39	25.00	0.00	10.00	50.39	6	100	0	
P7BP-18	B231420	Bicycle & Pedestrian	Pitt	NC-121 / US-258 (W Wilson St)	US-258 BUS (N Main St)	SR-2107 (Edward Main Rd)	Construct sidewalks and fill in sidewalk gaps along roadway.	22.76	11.38	25.00	0.00	10.00	46.38	7	100	0	
P7BP-04	B231365	Bicycle & Pedestrian	Beaufort	US-17 BUS	SR-1143 (Patrick Ln)	NC-33	Construct sidewalks along roadway.	21.20	10.60	25.00	0.00	10.00	45.60	8	100	0	
P7BP-15	B231413	Bicycle & Pedestrian	Pitt	SR-1568 (School Rd)	NC-33 (Pitt St)	SR-1565 (N Beaufort St)	Construct sidewalks along roadway.	20.79	10.40	25.00	0.00	10.00	45.40	9	100	0	
P7RL-01	R231444	Rail	Beaufort	NS NS Line	NS NS Line from MP 125.36 to MP 125.52 over Runyon Creek (Beaufort County)	N/A	Replace rail bridge on the NS Line from MP 125.36 to MP 125.52 over Runyon Creek in Beaufort County.	13.84	6.92	25.00	12.50	0.00	44.42	10	100	0	
P7FY-01	F231469	Ferry	Beaufort	Aurora - Bayview	Bayview-Aurora	N/A	Project will replace the aging River Class vessel (M/V Russell) with a new River Class vessel to increase safety, mobility, and reliability.	18.72	9.36	25.00	0.00	10.00	44.36	11	100	0	

									,								
P7BP-06	B230356	Bicycle & Pedestrian	Beaufort	N Market St	US-264 (E 5th St)	SR-1306 (E 15th St)	Construct bicycle lane within existing right-of-way along northbound lane.	33.25	16.63	25.00	0.00	0.00	41.63	12	100	0	
P7PT-03	T172112	Public Transit	Beaufort	Beaufort Area Transit System Maintenance Facility	Beaufort County	N/A	Construct a covered maintenance shelter for vehicle maintenance and repairs including a wash area electricity water and a locked storage area.	32.92	16.46	25.00	0.00	0.00	41.46	13	100	0	
P7BP-03	B231363	Bicycle & Pedestrian	Beaufort	W / E Old County Rd	US-264 BYP	US-264 BUS (Pamlico St)	Construct sidewalks and fill in sidewalk gaps along roadway.	12.65	6.33	25.00	0.00	10.00	41.33	14	100	0	
P7PT-02	T171252	Public Transit	Beaufort	Beaufort Area Transit System Administrative Office - Brick	Beaufort County	N/A	Construct a 2560 square foot brick building to serve as the administration facility for Beaufort Area Transit System.	32.29	16.15	25.00	0.00	0.00	41.15	15	100	0	
P7FYO-02	F192751	Ferry	Beaufort	Manns Harbor Shipyard	Manns Harbor Shipyard	N/A	Replacement of the aging synchro-Lift to increase reliability and ensure haul out capabilities	35.77	17.89	2.75	10.32	10.00	40.96	16	20	0	
P7AV-02	A231355	Aviation	Martin	MCZ - Martin County Airport: 10-Unit T- Hangar	Project is located at Martin County Airport, which sits near the Town of Everetts. Area of Influence is Martin County.	N/A	Construct 231 ft. x 51 ft. 10-unit T-Hangar. Includes PC Project Request Number: 4646.	24.13	12.07	18.75	0.00	10.00	40.82	17	100	0	
P7BP-02	B231361	Bicycle & Pedestrian	Beaufort	SR-1741 (King St)	NC-92 (Carteret St)	Front St	Construct sidewalks along roadway.	9.42	4.71	25.00	0.00	10.00	39.71	18	100	0	
P7BP-01	B231359	Bicycle & Pedestrian	Beaufort	Middle St	8th St	2nd St	Construct sidewalk along roadway.	8.39	4.20	25.00	0.00	10.00	39.20	19	100	0	
P7RL-02	R231453	Rail	Martin	CSX AB & ABC Lines	Nine locations from Rocky Mount (AB-121.1) to Tarboro (AB/ABC- 135.24) to Plymouth (ABC-186.5)	N/A	Replacement of legacy signal crossing controllers (PMD-1s, 2s, & 3s) on the Tarboro Sub from Rocky Mount (AB-121.54) to Tarboro (AB-135.28) by upgrading to the most current PMD units at 9 locations.	17.08	8.54	15.75	14.75	0.00	39.04	20	63	0	
P7PT-01	T130052	Public Transit	Beaufort	Beaufort Area Transit System - Expansion Vehicle	Beaufort County	N/A	Expansion vehicle	26.73	13.37	25.00	0.00	0.00	38.37	21	100	0	
P7BP-16	B231415	Bicycle & Pedestrian	Pitt	SR-1567 (Clarks Neck Rd)	Wilderness Ln	SR-1565 (N Grimesland Bridge Rd)	Construct on-road designated bicycle lane.	15.29	7.65	18.75	0.00	10.00	36.40	22	100	0	
P7BP-12	B170820	Bicycle & Pedestrian	Martin	Washington St in Williamston	Garrett Road	Peele Street	Install sidewalks and curb ramps along the west side of Washington St between the drainage ditch and easement limits.	24.63	12.32	12.50	0.00	10.00	34.82	23	100	0	
P7PT-04	T172104	Public Transit	Martin	Martin County Transit Bus Stops	Martin County. Locations: Walmart Piggly Wiggly Downtown Roanoke Landing Food Lion MC Farmer's Market in Williamston and Food Lion Downtown in Robersonville.	N/A	Install 8 bus stops with benches and shelters.	14.93	7.47	25.00	0.00	0.00	32.47	24	100	0	
P7BP-11	B231405	Bicycle & Pedestrian	Martin	US-64 ALT / US-13 (E Academy St)	N Grimes St	SR-1431 (Nelson Rd)	Construct sidewalks along roadway.	13.28	6.64	12.50	0.00	10.00	29.14	25	100	0	
P7BP-13	B231408	Bicycle & Pedestrian	Pitt	US-64 ALT (W Washington St)	SR-1429 (Cemetery Rd)	Jenkins St	Construct sidewalks along roadway.	9.95	4.98	12.50	0.00	10.00	27.48	26	100	0	
					•	•		•	-			•					

		Dievele C				I	Canaturat aidamalic										
P7BP-10	B231402	Bicycle & Pedestrian	Martin	James St	SR-1164 (N Main St)	Jones St	Construct sidewalks along roadway.	9.84	4.92	12.50	0.00	10.00	27.42	27	100	0	
P7BP-14	B231410	Bicycle & Pedestrian	Pitt	US-64 ALT (E Washington St)	East St	E Railroad St	Construct sidewalks along roadway.	9.51	4.76	12.50	0.00	10.00	27.26	28	100	0	
P7BP-09	B231401	Bicycle & Pedestrian	Martin	US-64 BUS (Main St)	Sunset Ave	Hardison St	Construct sidewalks along roadway.	8.96	4.48	12.50	0.00	10.00	26.98	29	100	0	
P7BP-08	B231400	Bicycle & Pedestrian	Martin	NC-125 / NC-903 (S Front St)	SR-1433 (W Main St)	SR-1429 (Penco Dr)	Construct sidewalks along roadway.	6.24	3.12	12.50	0.00	10.00	25.62	30	100	0	
P7FYO-03	F231106	Ferry	Beaufort	Manns Harbor Shipyard	Manns Harbor Shipyard	N/A	Construction of a dorm facility at the Manns Harbor Shipyard	28.85	14.43	0.00	0.00	10.00	24.43	31	20	0	
P7BP-17	B231417	Bicycle & Pedestrian	Pitt	SR-1565 (N Grimesland Bridge Rd)	SR-1567 (Clarks Neck Rd)	US-264	Construct on-road designated bicycle lane.	1.87	0.94	12.50	0.00	10.00	23.44	32	100	0	
P7FYO-01	F192745	Ferry	Beaufort	Manns Harbor Shipyard	Manns Harbor Shipyard	N/A	Project would be to replace the deteriorated current water tower with new 200,000 gallon ground storage tank at a new location on the Shipyard property. This project would also require additional pumps to supply adequate flow and a new well constructed.	25.77	12.89	0.00	0.00	10.00	22.89	33	20	0	
P7FYO-04	F231109	Ferry	Beaufort	Statewide: Support Vessel	All routes	N/A	Replace the aging crane barge Skyco that performs piling, bulkhead, and ramp and gantry work at each Ferry terminal in the system	20.39	10.20	0.00	0.00	10.00	20.20	34	20	0	
P7RL-03	R231461	Rail	Pitt	NS NS Line	Greenville to Raleigh via Wilson	N/A	Upgrade rail infrastructure to support new intercity passenger service from Greenville to Raleigh via Wilson on the NS Line. Project includes necessary infrastructure, stations, and passenger equipment to begin service with three round-trips per day.	14.33	7.17	4.25	0.00	0.00	11.42	35	7	0	
P7RLO-02	R231747	Rail	Pitt	NS NS Line (Greenville to Wilson Passenger Rail Corridor)	Greenville to Wilson	N/A	Upgrade rail infrastructure to support new intercity passenger service from Greenville to Wilson on the NS Line. Project includes necessary infrastructure, stations, and passenger equipment to begin service with three roundtrips per day. This project would also include a maintenance facility at one endpoint.	10.39	5.20	5.25	0.00	0.00	10.45	36	17	0	

P7RLO-01	R192921	Rail	Pitt	CSX AA, ABC, AB, A, NCRR/NS NC Lines (Greenville to Raleigh Passenger Rail Service via Rocky Mount)	Imperial Tobacco Site, Greenville to Raleigh Union Station via Rocky Mount	N/A	Upgrade rail infrastructure to support new intercity passenger service from the Imperial Tobacco Site in Greenville to Raleigh via Rocky Mount. Project includes necessary infrastructure, stations, and passenger equipment to begin service with three round-trips per day.	12.82	6.41	3.38	0.00	0.00	9.79	37	15	0	
P7RLO-05	R231755	Rail	Pitt	NS NS Line & CSX AC Line (Greenville to Goldsboro via Wilson)	Greenville to Goldsboro via Wilson	N/A	Upgrade and construct rail infrastructure, including new rail bed, to support a new intercity passenger service from Greenville to Wilson (NS NS Line) and Wilson to Goldsboro (CSX AC Line). Project includes necessary infrastructure, stations, and passenger equipment to begin service with three roundtrips per day. This project would also include a maintenance facility at one endpoint.	10.63	5.32	3.13	0.00	0.00	8.44	38	11	0	
P7RLO-03	R231749	Rail	Pitt	NS NS Line (Greenville to Wilson Corridor Modernization)	Greenville to Wilson	N/A	Upgrade rail infrastructure to bring up to NCDOT Rail standards to support future intercity rail passenger traffic. Project includes necessary infrastructure and improvements to signalization.	6.62	3.31	5.13	0.00	0.00	8.44	39	18	0	
P7RLO-04	R231744	Rail	Pitt	NS NS Line (Greenville to Raleigh Modernization)	Greenville to Raleigh	N/A	Upgrade signalization and straighten existing rail line as needed along the corridor to support future intercity rail passenger traffic.	6.33	3.17	3.38	0.00	0.00	6.54	40	8	0	



DRAFT PRIORITIZATION 7.0 DIVISION NEEDS LOCAL INPUT POINT ASSIGNMENTS - MID-EAST RURAL PLANNING ORGANIZATION TIER 3 - ALL REMAINING PROJECT RANKINGS IN BEAUFORT, MARTIN AND PITT COUNTIES

Internal ID	SPOT ID	Mode	Primary County (Within MERPO)	Route / Facility / Project Name	From / Cross Street / Location	To / Cross Street	Description	Division Needs Quantitative Score	Weighted Division Needs Quantitative Score (50%)	Combined County Priority Weighted Score (25%)	Combined Division Priority Weighted Score (25%)	Supplemental Project Development Points	Total Local Input Point Score	Rank	% Project within MERPO	Draft LIP Assignment	Reason for Deviation (If Applicable)
P7HWO-08	H231419	Highway	Pitt	NC 11	SR 1108 Littlefield Rd	N/A	Convert existing signalized intersection to a RCI	22.28	11.14	25.00	25.00	10.00	71.14	1	44	44	
P7HWC-02	H170813	Highway	Beaufort	NC 32	Brick Kiln Road	N/A	Improve intersection for safety and accommodate bicycles with wider lanes. The road is on a State Bike Route and East Coast Greenway.	25.45	12.73	25.00	0.00	30.00	67.73	2	100	100	
P7HWC-04	H170366	Highway	Pitt	NC 33	SR 1755 (Blackjack- Simpson Road)	SR 1760 (Mobleys Bridge Road)	Widen existing section of NC 33 to 4-lane divided boulevard with paved shoulders. Improve select intersections and create partial access control at minor intersections improving safety: Replace bridge over Chicod Creek. Add a shared use path and crossing options	22.65	11.33	25.00	0.00	30.00	66.33	3	48	48	
P7HW-06	H230132	Highway	Beaufort	US 264	NC-92	N/A	Convert existing intersection to one-lane roundabout.	26.62	13.31	25.00	25.00	0.00	63.31	4	100	100	
P7BP-07	B231391	Bicycle & Pedestrian	Martin	SR-1001 (E Bear Grass Rd)	SR-1106 (N Rogers St)	Taylor Est	Construct sidewalks along roadway.	5.01	2.51	25.00	25.00	10.00	62.51	5	100	0	Not recommended for LIP assignments in Tier 3 due to low quantitative score.
P7HW-01	H230116	Highway	Beaufort	US 264 Bypass (New Route - Washington Northern Bypass)	SR-1410 (VOA Rd)	US-17	Construct four-lane divided freeway on new location with 46' depressed median and paved shoulders. Construct interchanges at US-264, SR-1001 (Cherry Run Rd), and US-17.	24.38	12.19	25.00	0.00	20.00	57.19	6	100	100	Recommended for LIP assignments in Tier 3. Next highest- ranking project.
P7HW-05	H090738-A	Highway	Beaufort	NC 33	NC-306	US-17 BYP	Widen roadway to two- lane with TWLTL with 12 ft. lanes and 2 ft. paved shoulders.	19.53	9.77	25.00	0.00	20.00	54.77	7	100	0	Not recommended for LIP assignments in Tier 3 due to high- cost.
P7HW-17	H090738-B	Highway	Beaufort	NC 33	US 17 Busines	SR-1568 (Calvert St)	Widen roadway to two- lane TWLTL with 12 ft. lanes and paved shoulders.	22.00	11.00	22.38	0.00	20.00	53.38	8	100	98	Recommended for partial LIP assignments in Tier 3. Next highest-scoring project. Remaining LIP balance.


P7AV-04	A231357	Aviation	Beaufort	OCW - Warren Field: Runway 5-23 Taxiway	Project is located at Washington-Warren Airport (OCW). Area of influence is the City of Washington.	N/A	Construct full-length parallel taxiway along runway 5-23. Includes PC Project Request Number (Not Available)	35.78	17.89	25.00	0.00	10.00	52.89	9	100	0	
P7FY-02	F231438	Ferry	Beaufort	Aurora - Bayview	Bayview-Aurora	N/A	Replace Bayview and Aurora Operations Buildings / Comfort Centers.	30.77	15.39	25.00	0.00	10.00	50.39	10	100	0	
P7HWO-01	H185274	Highway	Martin	US 17	US 64	N/A	Construct interchange to allow mobility on future I87	20.38	10.19	18.75	0.00	20.00	48.94	11	100	0	
P7HW-15	H231352	Highway	Pitt	US 13, NC 11	NC 30	US-64 (Future I-87)	Upgrade to freeway / interstate standards.	14.10	7.05	21.25	0.00	20.00	48.30	12	85	0	
P7BP-18	B231420	Bicycle & Pedestrian	Pitt	NC-121 / US-258 (W Wilson St)	US-258 BUS (N Main St)	SR-2107 (Edward Main Rd)	Construct sidewalks and fill in sidewalk gaps along roadway.	22.76	11.38	25.00	0.00	10.00	46.38	13	100	0	
P7BP-04	B231365	Bicycle & Pedestrian	Beaufort	US-17 BUS	SR-1143 (Patrick Ln)	NC-33	Construct sidewalks along roadway.	21.20	10.60	25.00	0.00	10.00	45.60	14	100	0	
P7BP-15	B231413	Bicycle & Pedestrian	Pitt	SR-1568 (School Rd)	NC-33 (Pitt St)	SR-1565 (N Beaufort St)	Construct sidewalks along roadway.	20.79	10.40	25.00	0.00	10.00	45.40	15	100	0	
P7HW-13	H230843	Highway	Martin	NC 11	NC-125	Martin/Bertie Line	Widen to 12' lanes with 2' paved shoulders.	20.06	10.03	25.00	0.00	10.00	45.03	16	100	0	
P7HWO-02	H231288	Highway	Martin	US 17	US 64 Alt	Martin County/Bertie County Line, South end of Roanoke River Bridge	Upgrade US 17 to Interstate standards.	19.01	9.50	25.00	0.00	10.00	44.50	17	100	0	
P7RL-01	R231444	Rail	Beaufort	NS NS Line	NS NS Line from MP 125.36 to MP 125.52 over Runyon Creek (Beaufort County)	N/A	Replace rail bridge on the NS Line from MP 125.36 to MP 125.52 over Runyon Creek in Beaufort County.	13.84	6.92	25.00	12.50	0.00	44.42	18	100	0	
P7FY-01	F231469	Ferry	Beaufort	Aurora - Bayview	Bayview-Aurora	N/A	Project will replace the aging River Class vessel (M/V Russell) with a new River Class vessel to increase safety, mobility, and reliability.	18.72	9.36	25.00	0.00	10.00	44.36	19	100	0	
P7HW-16	H142101	Highway	Pitt	US 264, US 264 Bypass (Greenville Blvd NE)	NC 11 / US 13 (N Memorial Dr) in Pitt County	SR-1410 (VOA Rd) in Beaufort County	Upgrade roadway to limited control-of-access with service roads.	22.80	11.40	12.51	0.00	20.00	43.91	20	55	0	
P7BP-06	B230356	Bicycle & Pedestrian	Beaufort	N Market St	US-264 (E 5th St)	SR-1306 (E 15th St)	Construct bicycle lane within existing right-of-way along northbound lane.	33.25	16.63	25.00	0.00	0.00	41.63	21	100	0	
P7PT-03	T172112	Public Transit	Beaufort	Beaufort Area Transit System Maintenance Facility	Beaufort County	N/A	Construct a covered maintenance shelter for vehicle maintenance and repairs including a wash area electricity water and a locked storage area.	32.92	16.46	25.00	0.00	0.00	41.46	22	100	0	
P7BP-03	B231363	Bicycle & Pedestrian	Beaufort	W / E Old County Rd	US-264 BYP	US-264 BUS (Pamlico St)	Construct sidewalks and fill in sidewalk gaps along roadway.	12.65	6.33	25.00	0.00	10.00	41.33	23	100	0	
P7HW-02	H231222	Highway	Beaufort	US 264 Bypass (New Route - Washington Northern Bypass)	US-17	SR-1422 (Market St Ext)	Construct four-lane divided freeway on new location with 46 ft. depressed median and paved shoulders.	12.33	6.17	25.00	0.00	10.00	41.17	24	100	0	
P7PT-02	T171252	Public Transit	Beaufort	Beaufort Area Transit System Administrative Office - Brick	Beaufort County	N/A	Construct a 2560 square foot brick building to serve as the administration facility for Beaufort Area Transit System.	32.29	16.15	25.00	0.00	0.00	41.15	25	100	0	

P7FYO-02	F192751	Ferry	Beaufort	Manns Harbor Shipyard	Manns Harbor Shipyard	N/A	Replacement of the aging synchro-Lift to increase reliability and ensure haul out capabilities	35.77	17.89	2.75	10.32	10.00	40.96	26	20	0	
P7AV-02	A231355	Aviation	Martin	MCZ - Martin County Airport: 10-Unit T- Hangar	Project is located at Martin County Airport, which sits near the Town of Everetts. Area of Influence is Martin County.	N/A	Construct 231 ft. x 51 ft. 10-unit T-Hangar. Includes PC Project Request Number: 4646.	24.13	12.07	18.75	0.00	10.00	40.82	27	100	0	
P7HW-03	H231227	Highway	Beaufort	US 264 Business (New Route - Washington Northern Bypass)	SR-1422 (Market St Ext)	SR-1507 (Slatestone Rd)	Construct four-lane divided freeway on new location with 46 ft. depressed median and paved shoulders.	11.58	5.79	25.00	0.00	10.00	40.79	28	100	0	
P7HWO-07	H231221	Highway	Pitt	NC 11	NC 148 (Felix Harvey Pkwy)	NC 11 Bypass (South West Bypass)	Upgrade Expressway to Freeway (some on new location)	19.83	9.92	10.88	0.00	20.00	40.79	29	34	0	
P7BP-02	B231361	Bicycle & Pedestrian	Beaufort	SR-1741 (King St)	NC-92 (Carteret St)	Front St	Construct sidewalks along roadway.	9.42	4.71	25.00	0.00	10.00	39.71	30	100	0	
P7BP-01	B231359	Bicycle & Pedestrian	Beaufort	Middle St	8th St	2nd St	Construct sidewalk along roadway.	8.39	4.20	25.00	0.00	10.00	39.20	31	100	0	
P7RL-02	R231453	Rail	Martin	CSX AB & ABC Lines	Nine locations from Rocky Mount (AB-121.1) to Tarboro (AB/ABC- 135.24) to Plymouth (ABC-186.5)	N/A	Replacement of legacy signal crossing controllers (PMD-1s, 2s, & 3s) on the Tarboro Sub from Rocky Mount (AB-121.54) to Tarboro (AB-135.28) by upgrading to the most current PMD units at 9 locations.	17.08	8.54	15.75	14.75	0.00	39.04	32	63	0	
P7PT-01	T130052	Public Transit	Beaufort	Beaufort Area Transit System - Expansion Vehicle	Beaufort County	N/A	Expansion vehicle	26.73	13.37	25.00	0.00	0.00	38.37	33	100	0	
P7HW-04	H231236	Highway	Beaufort	US 264 Bypass (New Route - Washington Northern Bypass)	SR-1507 (Slatestone Rd)	US-264 (West of N Asbury Church Rd)	Construct four-lane divided freeway on new location with 46 ft. depressed median and paved shoulders	5.90	2.95	25.00	0.00	10.00	37.95	34	100	0	
P7BP-16	B231415	Bicycle & Pedestrian	Pitt	SR-1567 (Clarks Neck Rd)	Wilderness Ln	SR-1565 (N Grimesland Bridge Rd)	Construct on-road designated bicycle lane.	15.29	7.65	18.75	0.00	10.00	36.40	35	100	0	
P7BP-12	B170820	Bicycle & Pedestrian	Martin	Washington St in Williamston	Garrett Road	Peele Street	Install sidewalks and curb ramps along the west side of Washington St between the drainage ditch and easement limits.	24.63	12.32	12.50	0.00	10.00	34.82	36	100	0	
P7PT-04	T172104	Public Transit	Martin	Martin County Transit Bus Stops	Martin County. Locations: Walmart Piggly Wiggly Downtown Roanoke Landing Food Lion MC Farmer's Market in Williamston and Food Lion Downtown in Robersonville.	N/A	Install 8 bus stops with benches and shelters.	14.93	7.47	25.00	0.00	0.00	32.47	37	100	0	

P7HWO-05	H141724	Highway	Martin	US 17 (Future I-87)	US 64 at Williamston	US 13 North at Windsor	Upgrade roadway to Interstate. By improving the current major thoroughfare to an interstate, the project is intended to improve mobility, connectivity, as well as encouraging economic development. In conjunction with these improvements, the safety along the corridor should increase as access is more appropriately managed.	19.56	9.78	2.50	0.00	20.00	32.28	38	10	0	
P7HWO-03	H090103-D	Highway	Beaufort	US 17	SR 1646 (Mile Road) in Craven County	SR 1130 (C.C. Road) in Beaufort County	Widen to Multi-Lanes.	23.46	11.73	0.00	0.00	20.00	31.73	39	0	0	
P7BP-11	B231405	Bicycle & Pedestrian	Martin	US-64 ALT / US-13 (E Academy St)	N Grimes St	SR-1431 (Nelson Rd)	Construct sidewalks along roadway.	13.28	6.64	12.50	0.00	10.00	29.14	40	100	0	
P7HW-09	H230842	Highway	Martin	SR 1106 (Eds Grocery Rd)	SR-1001 (E Bear Grass Rd)	SR-1142 (Prison Camp Rd)	Widen to 12 ft. lanes with 2 ft. paved shoulders.	12.39	6.20	12.50	0.00	10.00	28.70	41	100	0	
P7BP-13	B231408	Bicycle & Pedestrian	Pitt	US-64 ALT (W Washington St)	SR-1429 (Cemetery Rd)	Jenkins St	Construct sidewalks along roadway.	9.95	4.98	12.50	0.00	10.00	27.48	42	100	0	
P7BP-10	B231402	Bicycle & Pedestrian	Martin	James St	SR-1164 (N Main St)	Jones St	Construct sidewalks along roadway.	9.84	4.92	12.50	0.00	10.00	27.42	43	100	0	
P7BP-14	B231410	Bicycle & Pedestrian	Pitt	US-64 ALT (E Washington St)	East St	E Railroad St	Construct sidewalks along roadway.	9.51	4.76	12.50	0.00	10.00	27.26	44	100	0	
P7BP-09	B231401	Bicycle & Pedestrian	Martin	US-64 BUS (Main St)	Sunset Ave	Hardison St	Construct sidewalks along roadway.	8.96	4.48	12.50	0.00	10.00	26.98	45	100	0	
P7HW-18	H230298	Highway	Pitt	NC 33	NC-42 (At Scotts Crossroads)	NC-222 (At Belvoir Crossroads)	Widen existing facility to four-lane divided with 46' depressed median and paved shoulders.	15.49	7.74	8.13	0.00	10.00	25.87	46	65	0	
P7BP-08	B231400	Bicycle & Pedestrian	Martin	NC-125 / NC-903 (S Front St)	SR-1433 (W Main St)	SR-1429 (Penco Dr)	Construct sidewalks along roadway.	6.24	3.12	12.50	0.00	10.00	25.62	47	100	0	
P7FYO-03	F231106	Ferry	Beaufort	Manns Harbor Shipyard	Manns Harbor Shipyard	N/A	Construction of a dorm facility at the Manns Harbor Shipyard	28.85	14.43	0.00	0.00	10.00	24.43	48	20	0	
P7BP-17	B231417	Bicycle & Pedestrian	Pitt	SR-1565 (N Grimesland Bridge Rd)	SR-1567 (Clarks Neck Rd)	US-264	Construct on-road designated bicycle lane.	1.87	0.94	12.50	0.00	10.00	23.44	49	100	0	
P7HWO-04	H090201	Highway	Martin	NC 11	NC 903 in Martin County	US 13 Bypass north of Ahoskie in Hertford County	Widen to Multi-Lanes	24.09	12.04	1.00	0.00	10.00	23.04	50	8	0	
P7FYO-01	F192745	Ferry	Beaufort	Manns Harbor Shipyard	Manns Harbor Shipyard	N/A	Project would be to replace the deteriorated current water tower with new 200,000 gallon ground storage tank at a new location on the Shipyard property. This project would also require additional pumps to supply adequate flow and a new well constructed.	25.77	12.89	0.00	0.00	10.00	22.89	51	20	0	
P7HWO-06	H185341	Highway	Martin	US 17 (Future I-87)	US 13 Business, US 17 Business, George Gray Road	SR 1521 (Cedar Landing Road)	Upgrade to interstate standards	20.39	10.20	0.00	0.00	10.00	20.20	52	3	0	
P7FYO-04	F231109	Ferry	Beaufort	Statewide: Support Vessel	All routes	N/A	Replace the aging crane barge Skyco that performs piling, bulkhead, and ramp and gantry work at each Ferry terminal in the system	20.39	10.20	0.00	0.00	10.00	20.20	53	20	0	

P7HW-10	H170819	Highway	Martin	SR 1159 (Robersonville Products Road)	SR-1159 (3rd St Extension / Robersonville Products Road), three-lane section east of Robersonville	NC-903	Widen road from 20 to 28 feet and add pavement strengthening.	13.50	6.75	0.00	0.00	10.00	16.75	54	100	0	
P7RL-03	R231461	Rail	Pitt	NS NS Line	Greenville to Raleigh via Wilson	N/A	Upgrade rail infrastructure to support new intercity passenger service from Greenville to Raleigh via Wilson on the NS Line. Project includes necessary infrastructure, stations, and passenger equipment to begin service with three round-trips per day.	14.33	7.17	4.25	0.00	0.00	11.42	55	7	0	
P7RLO-02	R231747	Rail	Pitt	NS NS Line (Greenville to Wilson Passenger Rail Corridor)	Greenville to Wilson	N/A	Upgrade rail infrastructure to support new intercity passenger service from Greenville to Wilson on the NS Line. Project includes necessary infrastructure, stations, and passenger equipment to begin service with three roundtrips per day. This project would also include a maintenance facility at one endpoint.	10.39	5.20	5.25	0.00	0.00	10.45	56	17	0	
P7RLO-01	R192921	Rail	Pitt	CSX AA, ABC, AB, A, NCRR/NS NC Lines (Greenville to Raleigh Passenger Rail Service via Rocky Mount)	Imperial Tobacco Site, Greenville to Raleigh Union Station via Rocky Mount	N/A	Upgrade rail infrastructure to support new intercity passenger service from the Imperial Tobacco Site in Greenville to Raleigh via Rocky Mount. Project includes necessary infrastructure, stations, and passenger equipment to begin service with three round-trips per day.	12.82	6.41	3.38	0.00	0.00	9.79	57	15	0	
P7RLO-05	R231755	Rail	Pitt	NS NS Line & CSX AC Line (Greenville to Goldsboro via Wilson)	Greenville to Goldsboro via Wilson	N/A	Upgrade and construct rail infrastructure, including new rail bed, to support a new intercity passenger service from Greenville to Wilson (NS NS Line) and Wilson to Goldsboro (CSX AC Line). Project includes necessary infrastructure, stations, and passenger equipment to begin service with three roundtrips per day. This project would also include a maintenance facility at one endpoint.	10.63	5.32	3.13	0.00	0.00	8.44	58	11	0	

P7RLO-03	R231749	Rail	Pitt	NS NS Line (Greenville to Wilson Corridor Modernization)	Greenville to Wilson	N/A	Upgrade rail infrastructure to bring up to NCDOT Rail standards to support future intercity rail passenger traffic. Project includes necessary infrastructure and improvements to signalization.	6.62	3.31	5.13	0.00	0.00	8.44	59	18	0	
P7RLO-04	R231744	Rail	Pitt	NS NS Line (Greenville to Raleigh Modernization)	Greenville to Raleigh	N/A	Upgrade signalization and straighten existing rail line as needed along the corridor to support future intercity rail passenger traffic.	6.33	3.17	3.38	0.00	0.00	6.54	60	8	0	
P7HW-08	H230844	Highway	Beaufort	SR 1509 (New Route - Aerospace Industrial Park Road)	SR-1509 (Springs Rd)	US-17 Busines (Carolina Ave)	Construct two-lane undivided roadway on new location with 12' lanes and 2' paved shoulders.	11.22	5.61	0.00	0.00	0.00	5.61	61	100	0	
P7HW-11	H230845	Highway	Martin	US 64 (Future I-87)	SR 1303 (Dixon Rd)	N/A	Convert existing grade separation to interchange.	6.17	3.08	0.00	0.00	0.00	3.08	62	100	0	



DRAFT PRIORITIZATION 7.0 DIVISION NEEDS LOCAL INPUT POINT ASSIGNMENTS MID-EAST RURAL PLANNING ORGANIZATION

Internal ID	SPOT ID	Mode	TIP	MPO(s) / RPO(s)	County(s)	Division(s)	Route / Facility / Project Name	From / Cross Street / Location	To / Cross Street	Description	Cost to NCDOT	Division Needs Quantitative Score	% Project within MERPO	Draft LIP Assignment
P7AV-01	A231354	Aviation		Mid-East RPO	Martin	01	MCZ - Martin County Airport: Fencing	Project is located at Martin County Airport in the central area of the county. Nearest municipality is the Town of Everetts to the south, and the area of influence is Martin County.	N/A	MCZ currently lacks full perimeter fencing. Wildlife such as deer are frequently spotted on the runway, causing significant safety issues for pilots attempting to take off and land. The Martin County Airport Commission wishes to have wildlife exclusion fencing with barbed wire and skirt around the full perimeter of the airport in order to prevent wildlife and trespassers from encroaching. Includes PC Project Request Number: 3063.	\$ 1,800,000	25.95	100	100
P7AV-02	A231355	Aviation		Mid-East RPO	Martin	01	MCZ - Martin County Airport: 10-Unit T- Hangar	Project is located at Martin County Airport, which sits near the Town of Everetts. Area of Influence is Martin County.	N/A	Construct 231 ft. x 51 ft. 10-unit T-Hangar. Includes PC Project Request Number: 4646.	\$ 1,728,000	24.13	100	0
P7AV-03	A231356	Aviation		Mid-East RPO	Martin	01	MCZ - Martin County Airport: AWOS & Beacon Clearing, and Land Acquisition	Project is located at Martin County Airport, near the Town of Everetts. Area of influence is Martin County.	N/A	Acquire land adjacent to MCZ (east side) for clearing. Includes PC Project Request Number: 4876.	\$ 648,000	28.60	100	100
P7AV-04	A231357	Aviation		Mid-East RPO	Beaufort	02	OCW - Warren Field: Runway 5-23 Taxiway	Project is located at Washington-Warren Airport (OCW). Area of influence is the City of Washington.	N/A	Construct full-length parallel taxiway along runway 5-23. Includes PC Project Request Number (Not Available)	\$ 2,142,000	35.78	100	0
P7BP-01	B231359	Bicycle & Pedestrian		Mid-East RPO	Beaufort	02	Middle St	8th St	2nd St	Construct sidewalk along roadway.	\$ 344,000	8.39	100	0
P7BP-02	B231361	Bicycle & Pedestrian		Mid-East RPO	Beaufort	02	SR-1741 (King St)	NC-92 (Carteret St)	Front St	Construct sidewalks along roadway.	\$ 340,200	9.42	100	0
P7BP-03	B231363	Bicycle & Pedestrian		Mid-East RPO	Beaufort	02	W / E Old County Rd	US-264 BYP	US-264 BUS (Pamlico St)	Construct sidewalks and fill in sidewalk gaps along roadway.	\$ 551,600	12.65	100	0
P7BP-04	B231365	Bicycle & Pedestrian		Mid-East RPO	Beaufort	02	US-17 BUS	SR-1143 (Patrick Ln)	NC-33	Construct sidewalks along roadway.	\$ 399,000	21.20	100	0
P7BP-05	B192820	Bicycle & Pedestrian		Mid-East RPO	Beaufort	02	SR-1501 (Highland Dr)	Health Department (S Reed Dr)	ECU Health Beaufort Hospital (E 12th St)	Construct sidewalks along roadway.	\$ 537,800	22.59	100	100

P7BP-06	B230356	Bicycle & Pedestrian	Mid-East RPO	Beaufort	02	N Market St	US-264 (E 5th St)	SR-1306 (E 15th St)	Construct bicycle lane within existing right-of-way along northbound lane.	\$ 430,600	33.25	100	0
P7BP-07	B231391	Bicycle & Pedestrian	Mid-East RPO	Martin	01	SR-1001 (E Bear Grass Rd)	SR-1106 (N Rogers St)	Taylor Est	Construct sidewalks along roadway.	\$ 738,400	5.01	100	0
P7BP-08	B231400	Bicycle & Pedestrian	Mid-East RPO	Martin	01	NC-125 / NC-903 (S Front St)	SR-1433 (W Main St)	SR-1429 (Penco Dr)	Construct sidewalks along roadway.	\$ 628,000	6.24	100	0
P7BP-09	B231401	Bicycle & Pedestrian	Mid-East RPO	Martin	01	US-64 BUS (Main St)	Sunset Ave	Hardison St	Construct sidewalks along roadway.	\$ 167,000	8.96	100	0
P7BP-10	B231402	Bicycle & Pedestrian	Mid-East RPO	Martin	01	James St	SR-1164 (N Main St)	Jones St	Construct sidewalks along roadway.	\$ 86,000	9.84	100	0
P7BP-11	B231405	Bicycle & Pedestrian	Mid-East RPO	Martin	01	US-64 ALT / US-13 (E Academy St)	N Grimes St	SR-1431 (Nelson Rd)	Construct sidewalks along roadway.	\$ 351,600	13.28	100	0
P7BP-12	B170820	Bicycle & Pedestrian	Mid-East RPO	Martin	01	Washington St in Williamston	Garrett Road	Peele Street	Install sidewalks and curb ramps along the west side of Washington St between the drainage ditch and easement limits.	\$ 688,800	24.63	100	0
P7BP-13	B231408	Bicycle & Pedestrian	Mid-East RPO	Pitt	02	Washington St)	SR-1429 (Cemetery Rd)	Jenkins St	Construct sidewalks along roadway.	\$ 598,800	9.95	100	0
P7BP-14	B231410	Bicycle & Pedestrian	Mid-East RPO	Pitt	02	US-64 ALT (E Washington St)	East St	E Railroad St	Construct sidewalks along roadway.	\$ 522,400	9.51	100	0
P7BP-15	B231413	Bicycle & Pedestrian	Mid-East RPO	Pitt	02	SR-1568 (School Rd)	NC-33 (Pitt St)	SR-1565 (N Beaufort St)	Construct sidewalks along roadway.	\$ 495,400	20.79	100	0
P7BP-16	B231415	Bicycle & Pedestrian	Mid-East RPO	Pitt	02	SR-1567 (Clarks Neck Rd)	Wilderness Ln	SR-1565 (N Grimesland Bridge Rd)	Construct on-road designated bicycle lane.	\$ 2,902,600	15.29	100	0
P7BP-17	B231417	Bicycle & Pedestrian	Mid-East RPO	Pitt	02	SR-1565 (N Grimesland Bridge Rd)	SR-1567 (Clarks Neck Rd)	US-264	Construct on-road designated bicycle lane.	\$ 420,400	1.87	100	0
P7BP-18	B231420	Bicycle & Pedestrian	Mid-East RPO	Pitt	02	NC-121 / US-258 (W Wilson St)	US-258 BUS (N Main St)	SR-2107 (Edward Main Rd)	Construct sidewalks and fill in sidewalk gaps along roadway.	\$ 1,985,000	22.76	100	0
P7FY-01	F231469	Ferry	Mid-East RPO	Beaufort	02	Aurora - Bayview	Bayview-Aurora	N/A	Project will replace the aging River Class vessel (M/V Russell) with a new River Class vessel to increase safety, mobility, and reliability.	\$ 25,768,160	18.72	100	0
P7FY-02	F231438	Ferry	Mid-East RPO	Beaufort	02	Aurora - Bayview	Bayview-Aurora	N/A	Replace Bayview and Aurora Operations Buildings / Comfort Centers.	\$ 1,379,000	30.77	100	0
P7FYO-01	F192745	Ferry	Albemarle RPO, Down East RPO, Mid-East RPO, Cape Fear RPO, Wilmington Urban Area MPO	Currituck, Dare, Hyde, Beaufort, Pamlico, Craven, Carteret, Brunswick, New Hanover	01, 02, 03	Manns Harbor Shipyard	Manns Harbor Shipyard	N/A	Project would be to replace the deteriorated current water tower with new 200,000 gallon ground storage tank at a new location on the Shipyard property. This project would also require additional pumps to supply adequate flow and a new well constructed.	10,000,000	25.77	20	0

P7FYO-02	F192751	Ferry	Albemarle RPO, Down East RPO, Mid-East RPO, Cape Fear RPO, Wilmington Urban Area MPO	Beaufort, Pamlico, Craven, Carteret,	01, 02, 03	Manns Harbor Shipyard	Manns Harbor Shipyard	N/A	Replacement of the aging synchro-Lift to increase reliability and ensure haul out capabilities	\$ 3,000,000	35.77	20	o
P7FYO-03	F231106	Ferry	Albemarle RPO, Down East RPO, Mid-East RPO, Cape Fear RPO, Wilmington Urban Area MPO	Dare, Hyde, Beaufort, Pamlico, Craven, Carteret,	01, 02, 03	Manns Harbor Shipyard	Manns Harbor Shipyard	N/A	Construction of a dorm facility at the Manns Harbor Shipyard	\$ 3,000,000	28.85	20	0
P7FYO-04	F231109	Ferry	Albemarle RPO, Down East RPO, Mid-East RPO, Cape Fear RPO, Wilmington Urban Area MPO	Beaufort, Pamlico, Craven, Carteret,	01, 02, 03	Statewide: Support Vessel	All routes	N/A	Replace the aging crane barge Skyco that performs piling, bulkhead, and ramp and gantry work at each Ferry terminal in the system	8,857,805	20.39	20	0
P7HW-01	H230116	Highway	Mid-East RPi	D Beaufort	02	US 264 Bypass (New Route - Washington Northern Bypass)	SR-1410 (VOA Rd)	US-17	Construct four-lane divided freeway on new location with 46' depressed median and paved shoulders. Construct interchanges at US-264, SR-1001 (Cherry Run Rd), and US-17.	\$ 203,200,000	24.38	100	100
P7HW-02	H231222	Highway	Mid-East RP	D Beaufort	02	US 264 Bypass (New Route - Washington Northern Bypass)	US-17	SR-1422 (Market St Ext)	Construct four-lane divided freeway on new location with 46 ft. depressed median and paved shoulders.	\$ 70,600,000	12.33	100	0
P7HW-03	H231227	Highway	Mid-East RPd	D Beaufort	02	US 264 Business (New Route - Washington Northern Bypass)	SR-1422 (Market St Ext)	SR-1507 (Slatestone Rd)	Construct four-lane divided freeway on new location with 46 ft. depressed median and paved shoulders.	\$ 166,500,000	11.58	100	0
P7HW-04	H231236	Highway	Mid-East RP	D Beaufort	02	US 264 Bypass (New Route - Washington Northern Bypass)	SR-1507 (Slatestone Rd)	US-264 (West of N Asbury Church Rd)	Construct four-lane divided freeway on new location with 46 ft. depressed median and paved shoulders	\$ 60,900,000	5.90	100	0
P7HW-05	H090738-A	Highway	Mid-East RP	D Beaufort	02	NC 33	NC-306	US-17 BYP	Widen roadway to two- lane with TWLTL with 12 ft. lanes and 2 ft. paved shoulders.	\$ 180,900,000	19.53	100	0
P7HW-06	H230132	Highway	Mid-East RP	D Beaufort	02	US 264	NC-92	N/A	Convert existing intersection to one-lane roundabout.	\$ 4,700,000	26.62	100	100
P7HW-07	H230030	Highway	Mid-East RP	D Beaufort	02	US 264 (John Small Avenue)	SR-1501 (Highland Dr)	SR-1303 (Brick Kiln Rd)	Convert existing four- lane with TWLTL to four- lane divided with 17 ft. 6 in. concrete median.	\$ 24,400,000	36.28	100	100

P7HW-08	H230844	Highway		Mid-East RPO	Beaufort	02	SR 1509 (New Route - Aerospace Industrial Park Road)	SR-1509 (Springs Rd)	US-17 Busines (Carolina Ave)	Construct two-lane undivided roadway on new location with 12' lanes and 2' paved shoulders.	\$ 19,500,000	11.22	100	0
P7HW-09	H230842	Highway		Mid-East RPO	Martin	01	SR 1106 (Eds Grocery Rd)	SR-1001 (E Bear Grass Rd)	SR-1142 (Prison Camp Rd)	Widen to 12 ft. lanes with 2 ft. paved shoulders.	\$ 23,000,000	12.39	100	0
P7HW-10	H170819	Highway		Mid-East RPO	Martin	01	SR 1159 (Robersonville Products Road)	SR-1159 (3rd St Extension / Robersonville Products Road), three-lane section east of Robersonville	NC-903	Widen road from 20 to 28 feet and add pavement strengthening.	\$ 49,100,000	13.50	100	0
P7HW-11	H230845	Highway		Mid-East RPO	Martin	01	US 64 (Future I-87)	SR 1303 (Dixon Rd)	N/A	Convert existing grade separation to interchange.	\$ 27,300,000	6.17	100	o
P7HW-12	H192969	Highway		Mid-East RPO, Upper Coastal Plain RPO	Martin, Edgecombe	01, 04	US 64 (Future I-87)	NC-11 / US-13	NC-903	Upgrade existing freeway to Interstate Standards. To include ITS and Signing Improvements, existing ramps (Exits 502,505, 507, 512, & 514) widen to 16' lane width. Future I-87.	\$ 46,700,000	17.87	81	81
P7HW-13	H230843	Highway		Mid-East RPO	Martin	01	NC 11	NC-125	Martin/Bertie Line	Widen to 12' lanes with 2' paved shoulders.	\$ 48,700,000	20.06	100	0
P7HW-14	H231349	Highway		Mid-East RPO, Greenville Urban Area MPO	Pitt	02	US 13, NC 11	US-264 Alternate	NC 30	Upgrade to freeway / interstate standards.	\$ 298,900,000	18.05	65	65
P7HW-15	H231352	Highway		Mid-East RPO, Upper Coastal Plain RPO	Pitt, Edgecombe	02, 04	US 13, NC 11	NC 30	US-64 (Future I-87)	Upgrade to freeway / interstate standards.	\$ 163,900,000	14.10	85	0
P7HW-16	H142101	Highway		Mid-East RPO, Greenville Urban Area MPO	Pitt, Beaufort	02	US 264, US 264 Bypass (Greenville Blvd NE)	NC 11 / US 13 (N Memorial Dr) in Pitt County	SR-1410 (VOA Rd) in Beaufort County		\$ 516,700,000	22.80	55	0
P7HW-17	H090738-B	Highway		Mid-East RPO	Beaufort, Pitt	02	NC 33	US 17 Busines	SR-1568 (Calvert St	Widen roadway to two- lane TWLTL with 12 ft. lanes and paved shoulders.	\$ 56,600,000	22.00	100	98
P7HW-18	H230298	Highway	R-3407 B	Mid-East RPO, Upper Coastal Plain RPO	Pitt, Edgecombe	02, 04	NC 33	NC-42 (At Scotts Crossroads)	NC-222 (At Belvoir Crossroads)	Widen existing facility to four-lane divided with 46' depressed median and paved shoulders.	\$ 163,400,000	15.49	65	
P7HWC-01	H090103-E	Highway	R-2513E	Mid-East RPO	Beaufort	02	US 17	SR 1130 (C.C. Road)	0.4 miles South of SR 1127 (Possum Track Road)	Widen to Multi-Lanes. Project ends .4 miles South of SR 1127 to join up with existing 4-lane section.	\$ 72,200,000	14.02	100	100
P7HWC-02	H170813	Highway	R-5897	Mid-East RPO	Beaufort	02	NC 32	Brick Kiln Road	N/A	Improve intersection for safety and accommodate bicycles with wider lanes. The road is on a State Bike Route and East Coast Greenway.	\$ 3,400,000	25.45	100	100

P7HWC-03	H192972	Highway		Mid-East RPO	Martin	01	US 17 (Future I-87)	US 64	Roanoke River Bridge	Upgrade Arterial to Interstate Standards	\$ 90,300,000	21.33	100	100
P7HWC-04	H170366	Highway	U-6215	Greenville Urban Area MPO, Mid- East RPO	Pitt	02	NC 33	SR 1755 (Blackjack- Simpson Road)	SR 1760 (Mobleys Bridge Road)	Widen existing section of NC 33 to 4-lane divided boulevard with paved shoulders. Improve select intersections and create partial access control at minor intersections improving safety: Replace bridge over Chicod Creek. Add a shared use path and crossing options	\$ 122,300,000	22.65	48	48
P7HWC-05	H192966	Highway		Mid-East RPO, Greenville Urban Area MPO	Pitt	02	NC 43	Worthington Road	NC 102	Widen roadway to 4- lane divided with 46 depressed median and paved shoulders. Bus stop improvements including shelters and benches or mobility hubs along the corridor shall be considered where appropriate.	\$ 239,900,000	25.08	64	64
P7HWO-01	H185274	Highway		Mid-East RPO	Martin	01	US 17	US 64	N/A	Construct interchange to allow mobility on future I87	\$ 100,100,000	20.38	100	0
P7HWO-02	H231288	Highway		Mid-East RPO	Martin	01	US 17	US 64 Alt	Martin County/Bertie County Line, South end of Roanoke River Bridge		\$ 93,100,000	19.01	100	0
P7HWO-03	H090103- D	Highway	R-2513D	Down East RPO, Mid- East RPO	Craven, Beaufort	02	US 17	SR 1646 (Mile Road) in Craven County	SR 1130 (C.C. Road) in Beaufort County	Widen to Multi-Lanes.	\$ 83,400,000	23.46	0	0
P7HWO-04	H090201	Highway	R-2900	Peanut Belt RPO, Mid- East RPO	Bertie, Hertford, Martin	01	NC 11	NC 903 in Martin County	US 13 Bypass north of Ahoskie in Hertford County	Widen to Multi-Lanes	\$ 598,300,000	24.09	8	0
P7HWO-05	H141724	Highway		Peanut Belt RPO, Mid- East RPO	Bertie, Martin	01	US 17 (Future I-87)	US 64 at Williamston	US 13 North at Windsor	Upgrade roadway to Interstate. By improving the current major thoroughfare to an interstate, the project is intended to improve mobility, connectivity, as well as encouraging economic development. In conjunction with these improvements, the safety along the corridor should increase as access is more appropriately managed.	\$ 240,300,000	19.56	10	0
P7HWO-06	H185341	Highway		Peanut Belt RPO, Mid- East RPO	Bertie, Martin	01	US 17 (Future I-87)	US 13 Business, US 17 Business, George Gray Road	SR 1521 (Cedar Landing Road)	Upgrade to interstate standards	\$ 138,100,000	20.39	3	0

P7HWO-07	H231221	Highway	R-5815	Eastern Carolina RPO, Mid-East RPO, Greenville Urban Area MPO	Pitt, Lenoir	02	NC 11	NC 148 (Felix Harvey Pkwy)	NC 11 Bypass (South West Bypass)	Upgrade Expressway to Freeway (some on new location)	\$ 380,600,000	19.83	34	0
P7HWO-08	H231419	Highway		Greenville Urban Area MPO, Mid- East RPO	Pitt	02	NC 11	SR 1108 Littlefield Rd	N/A	Convert existing signalized intersection to a RCI	\$ 1,500,000	22.28	44	44
P7PT-01	T130052	Public Transit		Mid-East RPO	Beaufort	02	Beaufort Area Transit System - Expansion Vehicle	Beaufort County	N/A	Expansion vehicle	\$ 60,000	26.73	100	0
P7PT-02	T171252	Public Transit		Mid-East RPO	Beaufort	02	Beaufort Area Transit System Administrative Office - Brick	Beaufort County	N/A	Construct a 2560 square foot brick building to serve as the administration facility for Beaufort Area Transit System.	\$ 300,000	32.29	100	0
P7PT-03	T172112	Public Transit		Mid-East RPO	Beaufort	02	Beaufort Area Transit System Maintenance Facility	Beaufort County	N/A	Construct a covered maintenance shelter for vehicle maintenance and repairs including a wash area electricity water and a locked storage area.	\$ 60,000	32.92	100	0
P7PT-04	T172104	Public Transit		Mid-East RPO	Martin	01	Martin County Transit Bus Stops	Martin County. Locations: Walmart Piggly Wiggly Downtown Roanoke Landing Food Lion MC Farmer's Market in Williamston and Food Lion Downtown in Robersonville.	N/A	Install 8 bus stops with benches and shelters.	\$ 60,000	14.93	100	0
P7RL-01	R231444	Rail		Mid-East RPO	Beaufort	02	NS NS Line	NS NS Line from MP 125.36 to MP 125.52 over Runyon Creek (Beaufort County)	N/A	Replace rail bridge on the NS Line from MP 125.36 to MP 125.52 over Runyon Creek in Beaufort County.	\$ 3,700,000	13.84	100	0
P7RL-02	R231453	Rail		Mid-East RPO, Upper Coastal Plain RPO, Rocky Mount Urban Area MPO, Albemarle RPO	Martin, Edgecombe, Pitt, Washington	01, 04, 02	CSX AB & ABC Lines	Nine locations from Rocky Mount (AB- 121.1) to Tarboro (AB/ABC-135.24) to Plymouth (ABC-186.5)	N/A	Replacement of legacy signal crossing controllers (PMD-1s, 2s, & 3s) on the Tarboro Sub from Rocky Mount (AB-121.54) to Tarboro (AB-135.28) by upgrading to the most current PMD units at 9 locations.	\$ 342,000	17.08	63	0

P7RL-03	R231461	Rail	Upper Coas Plain RPC Capital Are MPO, Easte Carolina RF Greenville Urban Are MPO, Mid East RPC	Wake, Wilson, Pitt, O, Nash, Greene, Johnston	04, 05, 02	NS NS Line	Greenville to Raleigh via Wilson	N/A	Upgrade rail infrastructure to support new intercity passenger service from Greenville to Raleigh via Wilson on the NS Line. Project includes necessary infrastructure, stations, and passenger equipment to begin service with three round-trips per day.	\$ 529,923,000	14.33	7	0
P7RLO-01	R192921	Rail	Upper Coas Plain RPC Capital Are MPO, Mid East RPO Rocky Mou Urban Are MPO, Greenville Urban Are MPO	Johnston, Edgecombe, Wilson, Pitt, Wake, Nash, Martin	04, 02, 05, 01	CSX AA, ABC, AB, A, NCRR/NS NC Lines (Greenville to Raleigh Passenger Rail Service via Rocky Mount)		N/A	Upgrade rail infrastructure to support new intercity passenger service from the Imperial Tobacco Site in Greenville to Raleigh via Rocky Mount. Project includes necessary infrastructure, stations, and passenger equipment to begin service with three round-trips per day.	\$ 624,877,000	12.82	15	0
P7RLO-02	R231747	Rail	Upper Coas Plain RPC Greenville Urban Are MPO, Easte Carolina RF Mid-East Rf	Pitt, Wilson, Greene O,	02, 04	NS NS Line (Greenville to Wilson Passenger Rail Corridor)	Greenville to Wilson	N/A	Upgrade rail infrastructure to support new intercity passenger service from Greenville to Wilson on the NS Line. Project includes necessary infrastructure, stations, and passenger equipment to begin service with three roundtrips per day. This project would also include a maintenance facility at one endpoint.	\$ 375,560,000	10.39	17	0
P7RLO-03	R231749	Rail	Upper Coas Plain RPC Eastern Carolina RF Greenville Urban Are MPO, Mid East RPC	O, Pitt, Wilson, Greene	02	NS NS Line (Greenville to Wilson Corridor Modernization)	Greenville to Wilson	N/A	Upgrade rail infrastructure to bring up to NCDOT Rail standards to support future intercity rail passenger traffic. Project includes necessary infrastructure and improvements to signalization.	\$ 142,000,000	6.62	18	0

P7RLO-04	R231744	Rail	Upper Coastal Plain RPO, Capital Area MPO, Eastern Carolina RPO, Greenville Urban Area MPO, Mid- East RPO	Wake, Wilson, Pitt, Nash, Greene, Johnston	04, 05, 02	NS NS Line (Greenville to Raleigh Modernization)	Greenville to Raleigh	N/A	Upgrade signalization and straighten existing rail line as needed along the corridor to support future intercity rail passenger traffic.	\$ 323,500,000	6.33	8	0
P7RLO-05	R231755	Rail	Upper Coastal Plain RPO, Eastern Carolina RPO, Goldsboro Urban Area MPO, Greenville Urban Area MPO, Mid- East RPO	Wayne, Wilson, Pitt	04, 02	NS NS Line & CSX AC Line (Greenville to Goldsboro via Wilson)	Greenville to Goldsboro via Wilson	N/A	Upgrade and construct rail infrastructure, including new rail bed, to support a new intercity passenger service from Greenville to Wilson (NS NS Line) and Wilson to Goldsboro (CSX AC Line). Project includes necessary infrastructure, stations, and passenger equipment to begin service with three roundtrips per day. This project would also include a maintenance facility at one endpoint.	503,703,000	10.63	11	0